ports of the same order: the allies of Dmitriy were to congregate in Kolomenskoye, which is in Moscow. The same fragment got into the chronicle twice.

The chronicle keeps superimposing Kolomna over Moscow all the time - for instance, having just told us about the troops gathering in Kolomna, the scribe proceeds to report that Dmitriy's army set forth from Moscow ([635], pages 144-145). We see yet another identification of Kolomna as the famous Kolomenskoye in Moscow. Furthermore, Tikhomirov reports that "Moscow had been the centre where the troops used to gather from other regions of Russia: '... a great many armies headed towards Moscow, heeding the Prince's call'. There were troops from Byeloozero, Yaroslavl, Rostov and Oustyug. The Muscovites constituted the majority of the Russian army, as one sees from the report about the regiment disposition in Kolomna and at the Kulikovo Field" ([841], page 47).

We are therefore of the opinion that Dmitriy Donskoi set forth from this very spot, which is the Kolomenskiy district of Moscow nowadays. Where did his army go?

2.7. The Kotly from the Kulikovo Battle and the Kotly in Moscow

According to the chronicle, Dmitriy set forth to march towards "Kotyol" ([635], pages 150-151). Can we find this name anywhere in Moscow? Have a look at the map, and you will instantly see the river Kotlovka near Kolomenskoye in Moscow, as well as the railway station of Nizhniye Kotly, which is also located nearby. A propos, if Dmitriy was marching in this direction indeed, he should have arrived to the vicinity of the Novodevichiy monastery, which is on the other bank of the Moskva river. Let us see whether the chronicle can confirm this.

2.8. The inspection before the battle at the Devichye Field, near the Devichiy Monastery, and the Novodevichiy Monastery on the **Devichye Field in Russia**

Dmitriy arranged an inspection of his troops "on the Devichye Field". The following is reported: "more than 150 thousand cavalrymen and infantrymen stood in formation, and Dmitriy rejoiced to see an




Fig. 6.6. A view from Zamoskvorechye with the Kamenniy Bridge. A fragment of P. Picart's engraving dating from circa 1707. Taken from [550], pages 162-163.




Fig. 6.7. A close-in of a fragment of the above engraving with "Devichiy Monastery". Taken from [550], pages 162-163.

army this great as he rode out to the vast Devichye Field" ([362], Volume 5, Chapter 1, page 37; also [635], pages 154-155). Furthermore, "The Tale of the Battle with Mamai" tells us explicitly that "in the morning the Great Prince ordered for all the troops to converge upon the field near the Devichiy Monastery" ([635], page 155).

Our reconstruction implies that we should find the Devichye Field somewhere on the territory of modern Moscow. It doesn't take us too long - one can identify them instantly as the large field in the bight of the Moskva River and the Novodevichiy Monastery located thereupon. This field is quite vast, and had once been officially known as the Devichye Field, qv in [554], page 246. Some of the old names have survived until the present day - Devichye Field Drive, formerly just Devichye Field, the Novodevichya em-




Fig. 6.8. An engraving dating from 1702 with a view of the Novodevichiy Monastery and its environs. Taken from [9], page 407).

bankment and the Novodevichiy Lane. We see the Devichiy Monastery on an old drawing of Moscow dating from circa 1707 entitled "A View of the Zamoskvorechye with the Kamenniy Bridge" ([550], page 163, qv in figs. 6.6 and 6.7). In fig. 6.8 one sees an old engraving that dates from 1702 with a view of the Novodevichiy Monastery and its environs as they were at the beginning of the XVIII century ([9], page 407). We can plainly see a large field; it had remained free of any constructions up until the early XVIII century.

We can therefore see how Dmitriy Donskoi had set forth from Kolomenskoye, crossed the Moskva and came to the Devichye Field, where he had held the inspection of his troops. The chronicle calls this crossing of the river the "passage over the Don"; one gets the obvious idea that the name Don had once been a mere synonym of the word "river". Let us remind the reader that, according to our reconstruction, Moscow had not yet been founded; therefore, the river may have also been called differently, which makes Don the old name of the Moscow, or simply a synonym of "river". See more about this below.

It is spectacular that the Zadonshchina is obviously referring to the Moskva by the name of Don: "Princess Marya had stood atop the walls of Moscow, lamenting: 'O Don, thou swiftly-flowing river ... bring my lord and husband Mikoula Vassilyevich back to me" ([635], page 105). Therefore, the river Don as mentioned in the chronicle had once run through Moscow, and can therefore be identified as the Moskva River; our hypothesis is confirmed by chronicle data.

2.9. The Devichiy Monastery, the Babiy Gorodok and the Polyanka on the right bank of the Moskva and the possibility of identifying them as the Devichye Field and the place where Dmitriy Donskoi had inspected his troops

Nowadays the Devichye Field is located on the left bank of the Moskva River. However, it is more likely that Dmitriy had inspected his troops as they had stood on the right bank of the river, before crossing it (this is how the "Tale of the Battle with Mamai" reports this event, qv in [635], page 155, and fig. 6.4. In this case, the inspection took place in the vicinity of the modern Polyanka, opposite the Kremlin, which had not yet existed in the epoch of Dmitriy Donskoi. The Kremlin was only built in the XVI century, qv below and also in Chron6. It appears that the socalled Babiy Gorodok ("maiden town") had been located on this very site ([803], Volume 2, page 587). It may have been known as Devichiy Gorodok as well (the first word also means "maiden" in Russia). The Babyegorodskiye Lanes were also located in this vicinity. The toponymy of this old Muscovite name is considered nebulous today:

"The Babyegorodskiye Lanes were called after the Babiy Gorodok, a place known since the XVII century ... the word "gorodok" [which translates as "small town" nowadays - Transl.] had stood for "fortification" in those days. The legend about the battle between the Tartars and the women who have presumably built the fortification in 1382 is not confirmed by any documental data". Quotation given according to [825], page 65. Thus, the place in question is in some relation to the legend of the battle with the Tartars in 1382, around the same time as the Battle of Kulikovo took place - this shouldn't surprise us, since this legend must be reflecting either the Kulikovo Battle itself, or a phantom duplicate thereof that wound up in 1382 (see more about it below).

V. V. Nazarevskiy reports the following about the "battle with the Tartars" in 1382 and the possible toponymy of the Babiy Gorodok: "there was a legend about several hundred peasant women, who were fleeing from the Tartars and begged to be let into the Kremlin. They were refused entry into the fortress due to fears of famine, so they built a wooden fortification on the right bank of the Moskva and stood



Fig. 6.9. Solyanka Street and the Church of Our Lady's Nativity at Kulishki, located on this street. We see the Kulikovo Field from the same perspective as the troops of Dmitriy Donskoi. The Taganskiy Hill (Red Hill), where Mamai's headquarters had stood, can be seen in the distance. On the left we see the steep foot of the hill, where the ambush of Vladimir Andreyevich was hidden. The Church of Our Lady's Nativity at Kulishki stands right where the ambush party engaged in battle with Mamai. The Battle of Kulikovo took place on the Day of Our Lady's Nativity, which is why the church was built here to commemorate this particular holy day. Photograph taken in 1997.

fast in defence; the name of the locale is allegedly derived therefrom" ([568], page 68). This report is most probably referring to a military encampment and not a mere wooden fortification.

Modern historians have come up with a great many theoretical explanations of the name; however, the official point of view is that "the exact toponymy of the name [Babiy Gorodok - Auth.] remains unknown - one version suggests that there had once been a fortification here, built by women who sought to defend themselves from enemies; another ponders the possibility that the Tartars may have chosen female slaves on the banks of the Moskva ... the most popular explanation is that the river bank was fortified (fortify = "gorodit" in Russian) by piles driven with the aid of hammers known as 'baby'" (quotation given according to [735], pages 298-301. We are of the opinion that the name in question has got nothing to do with hammers of any sort, and is more likely to reflect the participation of female warriors (amazons) in the Battle of Kulikovo.

We also find the Monastery of Our Lady's Nativity

nearby; let us remind the reader that the Battle of Kulikovo took place on the day of Our Lady's Nativity, and could well have been commemorated by the construction of a monastery with such a name, likewise the Church of Our Lady's Nativity upon the actual Kulikovo Field (Kulishki in Moscow), according to our reconstruction (see fig. 6.9).

"There is a 1472 chronicle entry that mentions the location of the Goloutvinskiy Yard in this vicinity; it had belonged to the Monastery of Our Lady's Nativity at Goloutvino, where one finds the famed confessional of Ivan III dating from 1504. The Parish Church of Our Lady's Nativity is known to have existed since 1625". Quoting according to [13], #107.

The fact that the Goloutvino monastery was founded to commemorate the Battle of Kulikovo is mentioned by V. G. Bryussova, for instance: "It is a known fact that Dmitriy Donskoi has built several churches to commemorate his victory on the Kulikovo Field - the monasteries at Doubenka, Goloutvino and Stromynka, and brought the construction of the church in Kolomna to completion [it is most likely that the church in question was built in the Kolomenskoye area of Moscow and not the town of Kolomna – Auth.]; the Church of All Saints at Kulishki was built in honour of all the warriors slain in the battle" ([100], page 121).

One has to say that the vicinity of the Babiy Gorodok had been ideal for holding a military inspection; nowadays we find the Oktyabrskaya Square here, as well as the streets Polyanka and Bolshaya Polyanka, whose names imply the existence of a large field in this region.

Let us recollect that the military inspection in question had taken place upon the Devichye Field. Above we already suggested that this field can be identified as the environs of the Novodevichiy Monastery' however, the monastery in question is somewhat further up the current of the Moskva River, and so Dmitriy would have to make a diversion in order to cross the river here, qv in fig. 6.4. It is most likely that Dmitriy had used the Krymskiy Ford, which we find right next to the modern Kremlin - there used to be a ford here, which made it a lot easier to cross the Moskva River. It turns out that the first nunnery in Moscow had once been located right here, near the place where the river Chertoriy used to flow into the Moskva (see

[62], page 187). The old way of referring to a nunnery is "devichiy monastyr", or "monastery for the maidens". The place in question identifies as the area around the Kropotkinskaya underground station in Moscow. L. A. Belyaev reports the following:

"We see a 'Church of St. Alexei, the Revered Servant of Our Lord, in the maiden monastery near Chertoriy' mentioned in the 1514 list of buildings compiled by Aleviz Noviy ... One of the candidates for the election held at the Council of 1551 came from 'Chertoriy, the convent of Alexei' ... a new monastery by the name of Zachatyevskiy was built on this site in 1584" ([62], pages 187-188). See also [331], Volume 1, Annex to Volume 1, Comment 93.

We can therefore see that the first nunnery (devichiy monastyr) in Moscow was located right next to the Devichye Field, where Dmitriy Donskoi had held a military inspection of his troops.

2.10. The crossing of the Moskva

The troops of Dmitriy Donskoi have most probably crossed the Moskva, referred to as "Don" in the chronicles, in the exact same place as we find the modern Krymskiy Bridge nowadays, where there had once been a ford called Stariy (Old) or Krimskiy (Crimean), qv in [803], Volume 2, page 407. Historians are of the opinion that there had once been a high road here, one that connected Kiev and Smolensk with Vladimir, Suzdal and Rostov the Great. It had crossed the Moskva where one sees the Krymskiy Bridge nowadays, and went towards the Kremlin, past the villages and meadows on the Moskva bank and further on to the north-west ([803], Volume 2, page 407). This may be the very same ford as Dmitriy Donskoi had used in order to cross the Don, or the Moskva River.

2.11. The Berezouy and the Bersenyevskaya **Embankment in Moscow**

Before crossing the river, Dmitriy Donskoi and his army had stood at a place called Berezouy ([635], pages 160-161). It is most noteworthy that the embankment of the Moskva River near the Bolshoi Kamenniy Bridge, right next to the Kremlin, which appears to be the place where Dmitriy's army had crossed the river, has been called Bersenyevskaya since times immemorial. Bersenyevka is a very old Muscovite name; it is presumed to date from the XIV century: "these are the marshlands where the Nikolskiy Monastery of Bersenyevka had once stood, also known as 'The Old Nikola'. It is mentioned in chronicle entries dating from 1390 and 1404". Quotation given according to [13], #24 and 76.

It is easy enough to notice that the words Berezouy and Bersen (Berzen) may easily be different versions of the same name observed in different chronicles.

One must also note that the Romanovian historians cannot find any similarly-called place anywhere in the region of the modern Don; each of their suggestions contradicts the data contained in the chronicles and the "tale". See more on this lengthy and fruitless discussion in [631], page 214.

2.12. The River Don and its relation to the Battle of Kulikovo. The Podonskove Yard in Moscow

According to the chronicles, Russian troops had crossed the Don on their way to the Kulikovo Field, qv in the CCRC, Volume 37, page 76. Dmitriy, the victor, as well as his brother, had called themselves "Donskoi".

Nowadays it is presumed that the river in question is the one that we know under the same name today; however, this modern river Don had most often been called Tanais in the Middle Ages - this is how foreign authors of the XV-XVII century had called it when they wrote about Moscovia (see Foreigners on Ancient Moscow. Moscow of the XV-XVII Century ([314]). Most of the Russian towns, cities rivers etc as mentioned in these traveller notes must have been known to the authors from their Russian interlocutors, since they figure under their Russian names that have remained the same until the present day (however, one may observe a certain similarity between the names Don and Tanais). Apparently, Tanais had been the word used by the Russians when they spoke to foreigners, qv in [314], pages 23 and 59, and so on). A propos, River Volga had also been given an alias - Ra ([314], page 23).

The obvious question to ask is as follows: what about the mediaeval location of the Russian river Don? Nowadays this name is associated with just one river; however, we learn that this name had once been a synonym of the word "river" in Russian, and remains one in several other languages to this very day.

The above is a known fact. M. Fasmer's Etymological Dictionary ([866], Volume 1, page 553) reports that the names Don and Dunai (Danube) had stood for "river" in many ancient languages – not just the Slavonic, but also Turkish, ancient Indian, Zend et al. The word Dunai, which is the Russian name of the Danube, still means "creek" in certain Russian dialects, whereas in Polish it means "deep river with steep banks". In Latvian, dunavas stands for a spring or a small river ([866], Volume 1, page 553).

Moreover, the names of two other large European rivers, Dnepr and Dniester, are derived from the word "Don" as well, since we see the unvocalized root DN at their beginning. As for Dunai (Danube), one plainly sees it to be another version of the name Don ([866], Volume 1, page 518).

Therefore, "Don" stands for "river"; therefore, any river could be referred to by this name. Since our hypothesis claims the Kulikovo field to have been located on the territory of the modern Moscow, one might well enquire about the location of the river Don - obviously, it can be identified as the Moskva. M. B. Plyukhanova also tells us that "the word Dunai was widely used in Slavic folklore for referring to large rivers – the Don, the Dnepr, the Moskva etc" ([661], page 18). This fact was eventually forgotten.

2.13. River Mecha on the Kulikovo Field as the Moskva River (or, alternatively, one of its tributaries called Mocha)

According to the chronicle, the Battle of Kulikovo had raged on for an entire day, at the end of which the troops of Mamai started to flee, and were driven towards River Mecha, "where many of the Tartars had drowned" (CCRC, Volume 37, page 76). Mamai himself survived, accompanied by several warriors. Therefore, River Mecha must be large enough for a human to drown there, located next to the battlefield, since all of the events took place on the same day. Where could this river possibly be? Nowadays one can find a small river called Krasivaya Mecha in the Tula region, where the battle is presumed to have taken place. However, one must bear in mind that no traces of the battle were found anywhere in this area; the very name could have appeared here a great deal later, when the omniscient historians decided that the Battle of Kulikovo was fought in the Tula region. This resulted in the construction of a monument to the heroes of Kulikovo in 1848-1850 and the foundation of a museum in these parts ([797], page 667). The name Krasivaya Mecha may well have been coined around the same time, so that the tourists would have sights to see.

However, if the Battle of Kulikovo was fought on the territory of the modern Moscow, where can we find River Mecha? The answer is simple – it is either the Moskva, or Mocha, its 52-kilometer-long tributary ([841], page 8). The names Mecha and Mocha are all but identical. However, the tributary in question flows into River Pakhra first, which, in turn, flows into the Moskva; the modern Mocha is located at some distance from Moscow.

Still the chronicle is most likely to be referring to the Moskva itself - a large river next to the Kulishki Field. The defeated troops of Mamai were driven towards the Moskva, and a large number of warriors could have drowned there. The name Mecha might also be a variation of the word Moskva. The matter is that the name Moskva stems from the name Mosokh, or Meshech, qv above - MSCH unvocalized. Also bear in mind that many Russian chronicles came from Poland - Königsberg etc (see above).

2.14. River Nepryadva on the Kulikovo Field and the Naprudnaya River on the Kulishki field in Moscow. **River Neglinka in Moscow**

The Battle of Kulikovo took place on River Nepryadva (CCRC, Volume 37, page 76). This river is mentioned in many chronicles that write about the Kulikovo battle; apparently, it was small, and ran right across the battlefield, and some of the warriors stood and fought in the river.

Can we locate a similarly-named river in Moscow? We can indeed – river Naproudnaya, also known as Samoteka - it runs right across the Kulishki Field ([284], page 54). One gets the distinct impression that the name Nepryadva is but a version of the name

Naprudnaya (it is derived from the Russian na prudu or na prudakh, - "next to a pond" or "surrounded by ponds", respectively).

Moreover, Naprudnaya River flows through the Kulishki in Moscow, or the Kulikovo Field itself. Indeed, we learn of the following: "The primary ... elevated area follows ... the flow of the river Naprudnaya (Samoteka), and then the river Neglinnaya, right into the Kremlin ... then alongside the streets Sretenka and Lubyanka (the ancient Kuchkovo Field) and into Kitai-Gorod" ([284], page 54). All of the above comprise the greater Kulikovo Field in Moscow.

The name Naprudnaya (Nepryadva) is one that we expect to encounter here, since there have always been many ponds in Moscow. Related names that have survived until this day include the Naprudniye Streets (the 1st and the 2nd), the Naprudniy Lane, Prudovaya Street, Prudovoy Drive and so on ([858]).

Moreover, there used to be a village called Naprudskoye to the north from the Kremlin, upon river Yaouza ([841], page 125). The names Nepryadva and Naprudnaya are similar - the ease of the transformation is obvious from another pond-related name (Prudovaya Street). A river by the name of Naprudnaya could have eventually become Naprudovaya and then Nepryadva.

Bear in mind that the name Nepryadva is italicised in some modern editions of the Zadonshchina (although we see the name sans italics as well). The italics mean that the name was "reconstructed" by someone in this particular instance.

Another river that had once flown through the Kulishki in Moscow is the Neglinka, which used to flow into the Moskva. It is a small river. Another name of the Kulishki was "Kuchkovo Field at Neglinnaya" ([841], page 51). The prefix "NE" in the name of a river is a rare occurrence; the names of the two rivers may have become confused due to the former existence of a weir and a pond upon the Neglinnaya, right next to the Kremlin. This is how Sigismund Herberstein described the area in the XVI century: "the source of the Neglima (Neglinnaya) is lost in the marshes; there is a weir upon the river near the city, right next to the strongest citadel [the Kremlin -Auth.]; it forms a reservoir, fills the rows before the citadel ... and flows into the Moskva close nearby" ([314], page 15).




Fig. 6.10. The Church of St. Vladimir in the Orchards on top of the hill adjacent to the Kulikovo Field and the Kulishki in Moscow. The ambush of Vladimir Andreyevich, whose intervention had decided the whole outcome of the battle, was hiding among the trees on the southern slope of the hill. Photograph taken in 1995.

2.15. The ambush of Vladimir Andrevevich on the Kulikovo Field and the Vladimirskaya Church in Moscow

The outcome of the Kulikovo Battle was decided by the ambush party led by Prince Vladimir Andreyevich and his military commander Dmitriy Bobrok. The battle was won due to their participation; their engagement in military action marks a break point in the course of the battle, and is related in detail in the "Tale of the Battle with Mamai" ([635], pages 177-179). It would be natural to expect some memory of the ambush party to survive in the vicinity of the battlefield. Indeed, we find the famous church of "St. Vladimir in the Orchards" on one of the hills nearby the Kulishki in Moscow; it exists until the present day on Starosadskiy Lane, qv in fig. 6.10. This must be where the ambush party of Vladimir Andreyevich had stood - it is the southern slope of the hill; it had once been covered in thick vegetation, and there were orchards on this site subsequently. Hence the name Starosadskiy, or Old Orchard Lane, likewise the orchards in the name of the church.



огранитонноцимнужанский име by 3 ROHHHICLE HOLLOWYHHIELDINYE . EPINE потволит имоужественизоваш . нтобо

Fig. 6.11. Foma Katsibey standing guard at River Chura near Mikhailov. Taken from [666], page 155 (80).

2.16. "River Chura at Mikhailov" next to the Kulikovo Field vs River Chura and the eight Mikhailovskiy Lanes in Moscow

Let us use the Artefacts of the Kulikovo Cycle ([631]), a collection of different reports concerned with the Battle of Kulikovo. The "Tale of Dmitriy Ivanovich, the Righteous Prince, and the Infamous Mamai, King of the Hellenes" ([631], pages 137-194) tells us about a warrior called Foma who had stood guard near River Chura at Mikhailovo. He had a vision from above and told the prince so: "the very same night a warrior called Foma, who had been renowned for his valiance, received orders from the Great Prince to stand guard against the perfidious foes at River Chura in Mikhailovo" ([631], pages 172-173). In fig. 6.11 we cite an ancient illustration to this passage taken from

the "Legend of the Kulikovo Battle" (the text and the miniatures are taken from the Litsevoy Svod of the XVI century, see [666]). River Chura can be seen in the bottom left miniature.

Other versions of the legend tell us the same; some of them mention Foma's nicknames (Katsibey, Khabycheyev and Khetsibeyev – see [631], pages 217, 242 and 359).

Therefore, the army of Dmitriy Donskoy had stood near River Chura at Mikhailovo before the very battle. Is there a river with such a name in Moscow? The answer is in the positive; moreover, it exists until the present day under the very same name (this fact was pointed out to us by I. B. Menshagin). In fig. 6.12 one sees a fragment of a modern map of Moscow with River Chura indicated thereupon; it neighbours with the Danilovskiy Monastery near the Leninskiy Avenue, and flows through the Muslim cemetery that had once been known as the Tartar Cemetery ([143]). The name Chura is a very old one, and we find it on the earliest maps of Moscow. Nearby we see Nizhniye Kotly, a place that Dmitriy's army had passed on its way towards the enemy.

And now to the most interesting fact – why does the "Legend" emphasise that the army had stood "near River Chura at Mikhailovo"? The river must have passed a village called Mikhailovo on its way, or some similarly-named place. Do we find one anywhere in the area that interests us? We do. A cursory glance at the map of Moscow in fig. 6.12 reveals a whole agglomeration of streets and lanes sharing the name of Mikhailovskiy right next to River Chura and the Muslim cemetery; eight Upper Mikhailovskiy Drives crossed by the Transverse Mikhailovskiy Drive. Finally, there is also the 1st and the 2nd Lower Mikhailovskiy Drive ([858], page 200). The latter aren't indicated on the map in question, but one finds them in the Streets of Moscow reference book ([858]). We think that there had once been a village called Mikhailov or Mikhailovo in these parts. Moreover, Chura is a very short river, and the double reference to Chura and Mikhailovo makes perfect sense.

This agglomeration is the only one of this kind in Moscow. The reference book ([858]) mentions nothing of the kind anywhere else. We have therefore just discovered some excellent factual proof for our reconstruction.